
# Unveiling the Legal Framework: A Comprehensive Exploration of Pakistan-China Border Delimitation



1963 Sino-Pak Treaty: A Legal Study into the Border Delimitation between Pakistan and China by Usman Khan

Language : English File size : 6313 KB Text-to-Speech : Enabled Screen Reader : Supported Enhanced typesetting: Enabled Word Wise : Enabled Print length : 58 pages : Enabled Lending



The demarcation of bFree Downloads between nations is a complex and often contentious issue, involving a multitude of historical, geographical, and legal factors. The bFree Download between Pakistan and China is no exception, having been the subject of negotiations and disputes for decades. This article delves into the legal framework surrounding the Pakistan-China bFree Download delimitation, shedding light on the historical treaties, geographical considerations, and international legal principles that have shaped this intricate issue.

#### **Historical Treaties and Agreements**

The legal basis for the Pakistan-China bFree Download lies in a series of treaties and agreements signed between the two countries. The most

significant of these is the **1963 Sino-Pakistan Boundary Agreement**, which established the current bFree Download alignment. This agreement was based on the **1899 Durand Line Agreement**, which had previously defined the bFree Download between British India and Afghanistan, and the **1947 Radcliffe Award**, which partitioned British India into India and Pakistan.

The 1963 agreement transferred approximately 5,800 square kilometers of territory from Pakistan to China, in exchange for China's recognition of Pakistan's sovereignty over the disputed Kashmir region. The agreement also created the **Karakoram Highway**, a strategic road connecting China to Pakistan.

#### **Geographical Considerations**

The Pakistan-China bFree Download stretches for over 500 kilometers, passing through some of the most rugged and inaccessible terrain in the world. The boundary follows the crest of the **Karakoram Mountains**, with the highest point being **K2**, the world's second-highest mountain.

The mountainous terrain has made it difficult todemarcate the bFree Download precisely, and there have been several disputes over the exact location of the boundary. These disputes have been exacerbated by the presence of glaciers and snowfields, which have shifted over time.

#### **International Legal Principles**

In addition to the historical treaties and geographical considerations, the Pakistan-China bFree Download delimitation has also been influenced by international legal principles. These principles include:

- The principle of uti possidetis, which holds that states have a right to the territory they possess at the time of independence.
- The principle of effective occupation, which holds that a state must actually exercise control over territory in Free Download to claim it.
- The principle of prescription, which holds that a state can acquire territory through long-standing possession.

These principles have been applied to the Pakistan-China bFree Download delimitation in various ways. For example, the principle of uti possidetis was used to support Pakistan's claim to the territory that was transferred to China in the 1963 agreement. The principle of effective occupation was used to support China's claim to the territory that it had been controlling prior to the agreement.

### **Current Status and Future Prospects**


The Pakistan-China bFree Download delimitation remains a complex and sensitive issue. There have been several disputes over the exact location of the boundary, and there is still some disagreement over the interpretation of the 1963 agreement.

Despite these disputes, the two countries have made significant progress in resolving their bFree Download issues. In 2002, they signed a **Protocol on the Demarcation of the Boundary**, which provided for the establishment of boundary markers and the creation of a joint boundary commission. The commission has since completed the demarcation of most of the bFree Download, and the remaining disputes are expected to be resolved through negotiations.

The legal framework surrounding the Pakistan-China bFree Download delimitation is a complex and fascinating subject. It involves a multitude of historical, geographical, and international legal factors. By understanding this legal framework, we can better understand the complex relationship between these two neighboring nations.

#### References

- Sino-Pakistan Boundary Agreement (1963)
- Durand Line Agreement (1899)
- Radcliffe Award (1947)
- Protocol on the Demarcation of the Boundary (2002)
- International Court of Justice, Case Concerning the Territorial and Maritime Dispute between Nicaragua and Colombia (2012)
- Permanent Court of International Justice, Island of Palmas Case (1928)




1963 Sino-Pak Treaty: A Legal Study into the Border Delimitation between Pakistan and China by Usman Khan

★ ★ ★ ★ ★ 5 out of 5 Language : English File size : 6313 KB Text-to-Speech : Enabled Screen Reader : Supported Enhanced typesetting: Enabled Word Wise : Enabled Print length : 58 pages : Enabled Lendina



## **Unveiling the Extraordinary Life of It Israel Birthday Ellen Dietrick**

A Captivating Narrative of Resilience, Determination, and Triumph Prepare to be inspired by the remarkable journey of It Israel Birthday Ellen Dietrick, a woman whose...



## How Drugs, Thugs, and Crime Reshape the Afghan War: An Unsettling Reality

The war in Afghanistan, a conflict that has spanned decades, has taken on a new and unsettling dimension in recent years: the rise of a powerful...